
NOTICE OF PROPOSED GRANT OF EXPLORATION PERMIT FOR MINERALS

NATIVE TITLE ACT 1993 (CTH) SECTION 29


The Queensland Minister for Resources and Critical Minerals, PO Box 15216, City East, Queensland, 4002, hereby gives notice in accordance with section 29 of the *Native Title Act 1993* (Cth) of the proposed grant of the Exploration Permit for Minerals (EPM) shown below, subject to the provisions of the *Mineral Resources Act 1989* (Qld).

EPM 28851 applied for by GRAPHCO PTY LTD, ACN 659 710 568, over an area of 100 sub-blocks (325 km²), centred approximately 96 km West-Northwest of Georgetown, in the locality of the Croydon Shire Council and Etheridge Shire Council.

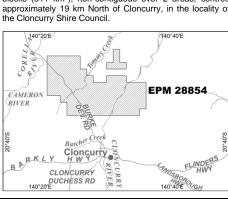


EPM 28865 applied for by STRATEGIC ENERGY RESOURCES LIMITED, ACN 051 212 429, over an area of 61 sub-blocks (196 km²), centred approximately 127 km

EPM 28852 applied for by RENEGADE EXPLORATION (QLD) PTY LTD, ACN 645 510 078, over an area of 35 subblocks (110 km²), centred approximately 9 km North of Barcaldine, in the locality of the Barcaldine Regional Council.



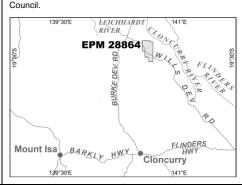
EPM 28866 applied for by COPPER GREEN PTY LTD, ACN 119 559 974, over an area of 100 sub-blocks (328 km²), centred approximately 132 km South-West of Lakeland, in the locality of the Mareeba Shire Council.



EPM 28854 applied for by COPPERQUEST AUSTRALIA

PTY LTD, ACN 647 983 006, over an area of 97 subblocks (311 km²), non-contiguous over 2 areas, centred

EPM 28867 applied for by COPPER GREEN PTY LTD, ACN 119 559 974, over an area of 100 sub-blocks (328 km²), centred approximately 147 km South-West of Lakeland, in the locality of the Cook Shire Council and Mareeba Shire Council.



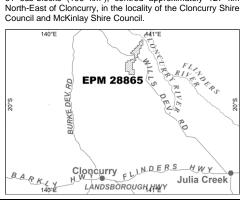
RESOURCES LIMITED, ACN 051 212 429, over an area

of 100 sub-blocks (322 km²), centred approximately 144 km North of Cloncurry, in the locality of the Cloncurry Shire

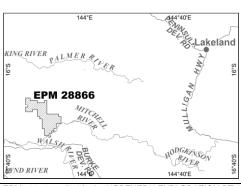
EPM 28864

applied for by STRATEGIC ENERGY

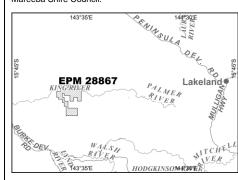
EPM 28868 applied for by QUEENSLAND METAL HOLDINGS PTY LTD, ACN 669 479 547, over an area of 23 sub-blocks (70 km²), non-contiguous over 2 areas, centred approximately 21 km West-Southwest of Tiaro, in the locality of the Fraser Coast Regional Council.




EPM 28869 applied for by LIBERATION RESOURCES PTY LTD, ACN 644 163 459, over an area of 100 sub-blocks (323 km²), non-contiguous over 2 areas, centred approximately 126 km North-West of Charters Towers, in the locality of the Charters Towers Regional Council.




EPM 28870 applied for by NORTHERN EXPLORATION PTY LTD, ACN 092 403 506, over an area of 51 sub-blocks (160 km²), centred approximately 41 km North-East of Duaringa, in the locality of the Central Highlands Regional Council, Rockhampton Regional Council and Woorabinda Shire Council.



EPM 28872 applied for by QRDBD DEVELOPMENTS PTY LTD, ACN 651 168 982, over an area of 87 sub-blocks (283 km²), centred approximately 46 km South-West of Mount Garnet, in the locality of the Mareeba Shire Council and Tablelands Regional Council.



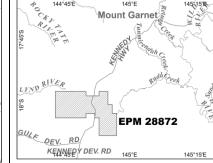
EPM 28874 applied for by MOUNTAINBLUE MINERAL PTY LTD, ACN 669 098 766, over an area of 77 subblocks (252 km²), non-contiguous over 2 areas, centred approximately 90 km West of Port Douglas, in the locality of the Mareeba Shire Council.



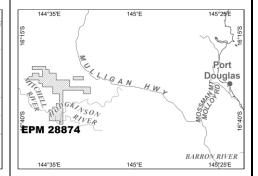
EPM 28877 applied for by STRATEGIC ENERGY RESOURCES LIMITED, ACN 051 212 429, over an area of 100 sub-blocks (327 km²), centred approximately 75 km North-West of Chillagoe, in the locality of the Mareeba Shire




EPM 28878 applied for by STRATEGIC ENERGY RESOURCES LIMITED, ACN 051 212 429, over an area of 100 sub-blocks (327 km²), centred approximately 115 km North-West of Dimbulah, in the locality of the Mareeba Shire Council



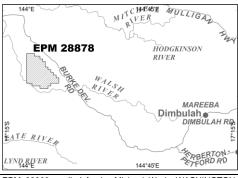
EPM 28879 applied for by STRATEGIC ENERGY RESOURCES LIMITED, ACN 051 212 429, over an area of 100 sub-blocks (327 km²), centred approximately 97 km North-West of Chillagoe, in the locality of the Mareeba Shire Council.



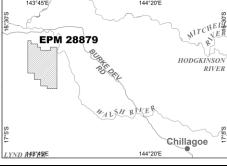
EPM 28880 applied for by STRATEGIC ENERGY RESOURCES LIMITED, ACN 051 212 429, over an area of 100 sub-blocks (327 km²), centred approximately 114 km North-West of Chillagoe, in the locality of the Mareeba Shire Council.



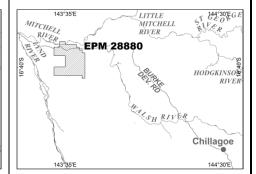
EPM 28897 applied for by NORTHERN EXPLORATION PTY LTD, ACN 092 403 506, over an area of 49 sub-blocks (158 km²), centred approximately 77 km South-East of Greenvale, in the locality of the Charters Towers Regional Council.



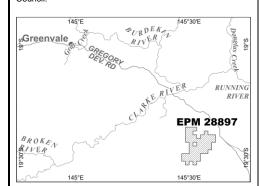
EPM 28900 applied for by Michael Wade WASHINGTON, over an area of 4 sub-blocks (12 km²), centred approximately 159 km North-West of Stonehenge, in the locality of the



EPM 28901 applied for by QRDBD DEVELOPMENTS PTY LTD, ACN 651 168 982, over an area of 100 sub-blocks (326 km²), centred approximately 31 km West of Mount Garnet, in the locality of the Mareeba Shire Council and Tablelands Regional Council.



EPM 28902 applied for by QRDBD DEVELOPMENTS PTY LTD, ACN 651 168 982, over an area of 59 sub-blocks (192 km²), centred approximately 24 km East of Dimbulah,



TOUTHER STORES S

EPM 28901

SOLUTION AND THE REPORT OF THE RE

EPM 28902

WALL DIMBUCATERD

DIMBUCATERD

145*10'E

145*10'E

145*10'E

145*10'E

145*10'E

145*10'E

145*10'E

Nature of Act(s): The grant of the Exploration Permit for Minerals under the Mineral Resources Act 1989 (QId), authorises the holder to explore for minerals for a term not exceeding five (5) years with the possibility of renewal for a term not exceeding five (5) years. It is proposed to grant and renew the Exploration Permit for Minerals subject to the Mineral Resources Act 1989 (QId) and the Native Title Protection Conditions.

Name and Address of person doing Act(s): It is proposed that the Exploration Permit for Minerals be granted subject to the provisions of the Mineral Resources Act 1989 (Qld) by the Queensland Minister for Resources and Critical Minerals, PO Box 15216, City East, Queensland, 4002

Native Title Parties: Under the Native Title Act 1993 (Cth), any person who is a 'native title party' is entitled to certain rights in relation to the proposed grant of the Exploration Permit for Minerals. Under section 30 of the Native Title Act 1993 (Cth), persons have until three (3) months after Notification Day to take certain steps to become native title party is neglected to the Federal Court, Brisbane Registry, Level 6, Harry Gibbs Commonwealth Law Courts Building, 119 North Quay, Brisbane, Queensland, 4000. Telephone: (07) 3248 1100 or Email: gldreg@fedcourt.gov.au.

Further information: May be obtained from the Department of Resources, Mineral Assessment Hub, Level 9, Verde Tower, 445 Flinders Street, Townsville, Queensland, 4810. Telephone: (07) 4447 9230 or Email: MineralHub@resources.qld.gov.au.

Expedited Procedure: The State of Queensland considers the grant of the Exploration Permit for Minerals to which this notice applies, is an act attracting the Expedited Procedure. The Exploration Permit for Minerals may be granted unless, within a period of four (4) months after the Notification Day a native title party lodges an objection in respect of the individual Exploration Permit for Minerals with the National Native Title Tribunal against the inclusion of the statement that the State considers the grant of that Exploration Permit for Minerals is a future act attracting the Expedited Procedure. Enquiries in relation to lodging an objection should be directed to the National Native Title Tribunal, Level 5, Harry Gibbs Commonwealth Law Courts Building, 119 North Quay, Brisbane, Queensland, 4000. Telephone: (07) 3052 4040.

Notification Day: 17 July 2024

Dated: 17 June 2024

Signed:





Executive Director for Minister for Resources and Critical Minerals